

The Mayor's Plan for Restoring and Revitalizing the Anacostia River







Vision for a Restored Anacostia



Wooded Buffers on Watts Branch



Canoeing the 'Kingfisher Trail' on the Tidal Anacostia River



Restored Kingman Lake



Crew Team at Anacostia Waterfront Park





Overview



- Vision Green DC
- Urban Sustainability
- Anacostia Restoration
 - Watershed Restoration
 - Fisheries and Wildlife
 - Regulation and Development







Green DC Agenda



- Blueprint for a healthier, more sustainable city
- Spotlight on Anacostia Restoration
 - Current Successes and Key Commitments across the District Government



green.dc.gov/agenda web portal

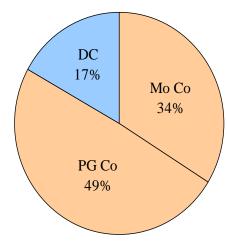




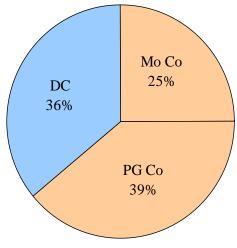


Anacostia Watershed Overview

Watershed Size: 176 sq. miles













Existing Conditions



- One of the most polluted rivers in the nation
- One of three waterways in the Chesapeake Bay designated "priority urban rivers" by the EPA Chesapeake Bay Program



Severe Erosion, Ft. Dupont Tributary



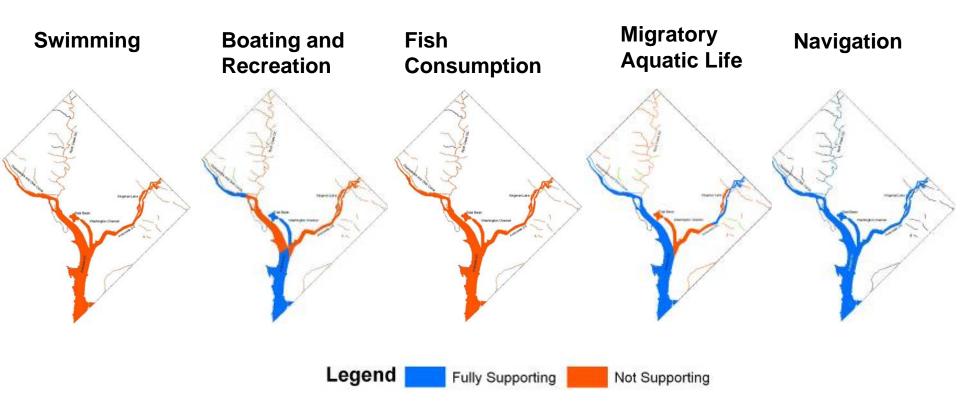
Blue Heron above Trash Collection Boom





Pollution in the Anacostia





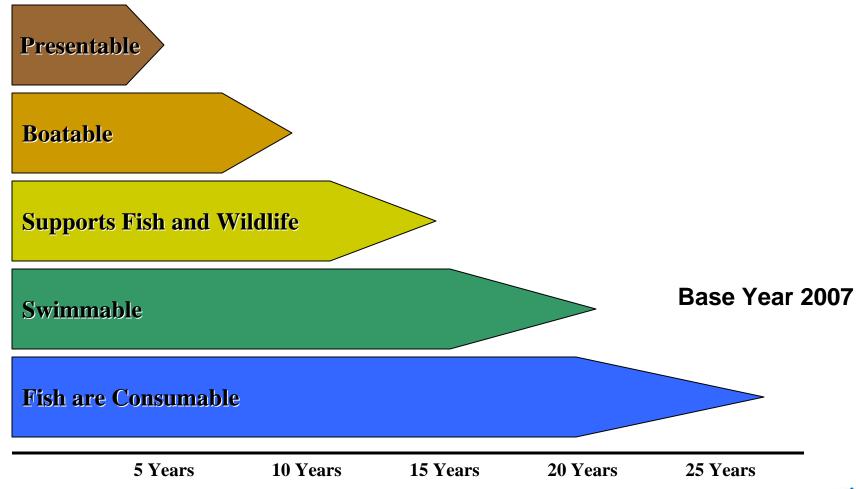
Areas in orange do not meet water quality standards for the activity.





Anacostia 2032 Plan









Anacostia 2032 Plan



- Make tributary streams trash free
- Reduce combined sewer overflows by 98 percent
- Restore habitat and natural function of the river and tributaries using:
 - Natural channel design
 - Planting and protecting riparian forest buffers
 - Creating tidal and non-tidal wetlands
- Require use of Low Impact Development (LID) and offer incentives to manage stormwater onsite
- Clean up legacy toxic sites in the river
- Negotiate enforceable pollutant strategies for waters flowing from Maryland





Wetland Restoration



Three wetlands restored since 2000 to create 61 acres of tidal wetland habitat and improve water quality





Hibiscus flowering in the Heritage wetland off of Kingman Island

The River Fringe wetland adjacent to the River Terrace Community was created in 2003





Trash Removal



Inlet screens in the Fort

Dupont watershed

•Commitment for three "trash free" Anacostia tributaries by 2010 through storm drain screens and instream trash traps.



Bandalong trash trap in the Watts Branch watershed

Trash net in the Nash Run watershed





Stream Restoration



•Three projects in design to restore natural channel conditions and "daylight" streams (bringing piped stream back to the surface).













Fisheries and Wildlife



American Shad Restoration



Sportfish Restoration





Fisheries and Wildlife



- Regulatory protections under the District's Water Pollution Control Act:
 - Protection of aquatic resources
 - Fishing licenses
 - Closed seasons
 - Creel and Slot limits
 - Moratorium on in-river construction
 - during spawning season







Policy and Regulation



Green Building Act

 Public and publicly-financed buildings must meet LEED green building standards

Anacostia Waterfront Development Standards

 Higher standards for building, stormwater management and site design in the Anacostia Zone

Stormwater Regulations and Fees

- Proposal for new development to manage stormwater on-site to protect rivers and streams
- Stormwater fees shifting in an impervious area basis (based on the amount of roof, pavement or hard surface on a property)





Green Building



- Energy and water efficiency
- Improved indoor air quality
- Transit-oriented
- Reduced waste





HD Woodson High School

Anacostia Library





Green Infrastructure



- Manage water on-site
- Less polluted runoff
- Schoolyard greening









Green Economy



- Summer youth employment programs
- Adult workforce development and training programs
- Career ladder for green economy







Questions and Information



Websites

- www.green.dc.gov (also look for "Green DC Agenda")
- www.theanacostiawaterfront.com
- www.anacostia.net

Contacts

- Wildlife Bryan King bryan.king@dc.gov
- Restoration Peter Hill peter.hill@dc.gov
- 2032 Plan Steve Saari steve.saari@dc.gov
- Sustainability Brendan Shane brendan.shane@dc.gov



